# Padre/Mustang Island Mobility Plan ISAC





#### **Presentation Outline**

- 01 Project Overview
- **02** Existing Conditions
- 03 Online Survey and Map
- 04 Project Schedule
- **05** Q&A



#### **Project Overview**

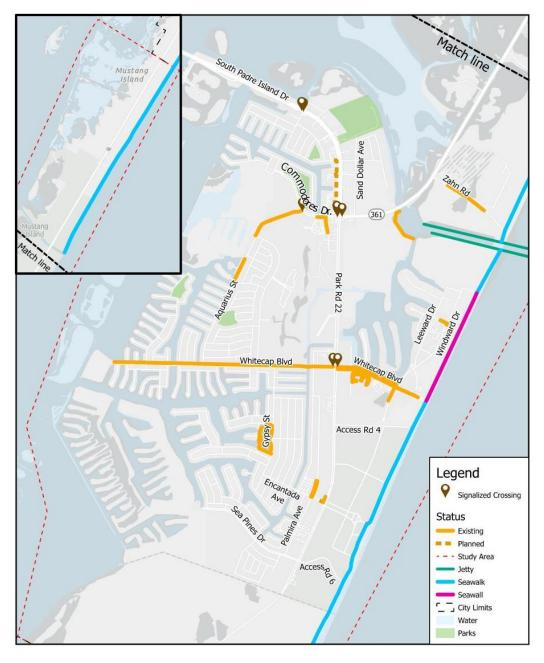
A multimodal transportation plan to identify walking, cycling, golf cart and watercraft pathways that **connect** residential neighborhoods to commercial and retail uses, as well as critical routes.

The Plan will also look at the infrastructure design criteria for the recommended routes based on industry best practices.

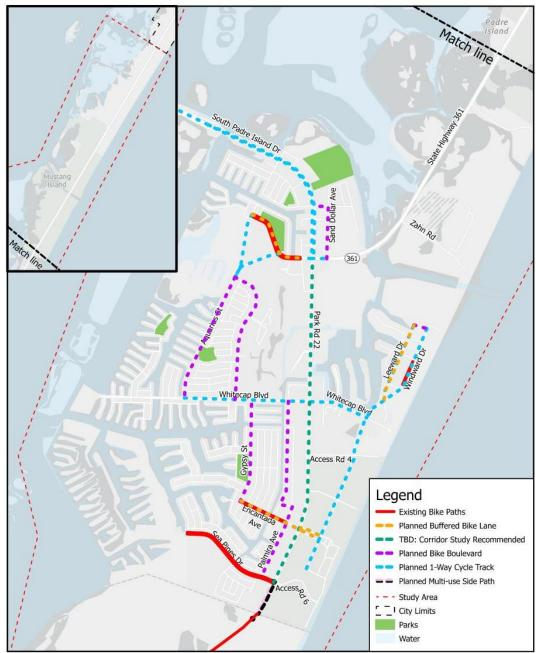
#### **Roadway Infrastructure**

#### Legend - - - Study Area Right Of Way City Limits Transportation Plan RA3, Existing F1, Existing A2, Existing C1, Existing C1, Proposed - C2, Existing Type A: Expressway C2, Proposed (variable lanes) C3, Existing Type D: Secondary Thoroughfare (4 lanes divided) CB, Exisitng Type E: Secondary Thoroughfare (4 lanes undivided) Sea Wall, Existing Type F: collector Street (2 lanes undivided)

#### **Pedestrian Infrastructure**



#### **Bicycle Infrastructure**



#### **Potential Golf Cart/NEV**

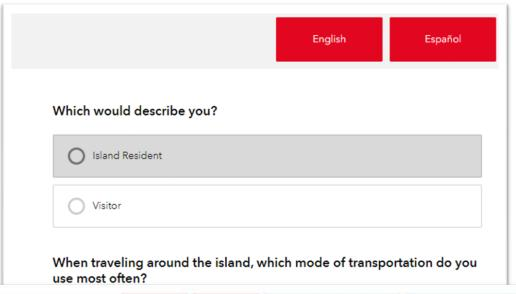


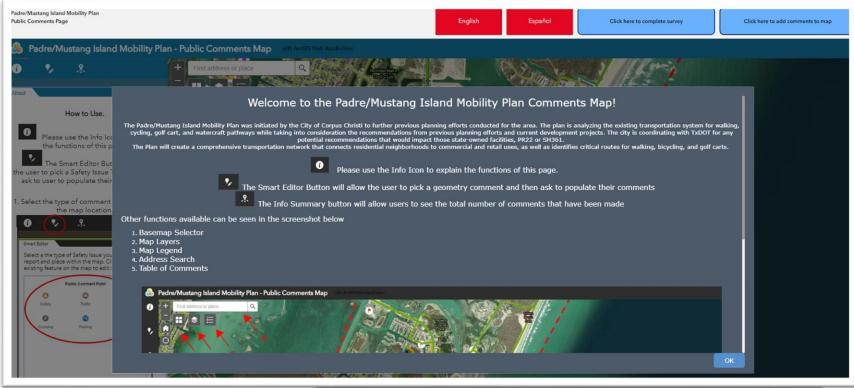
#### **Online Survey & Comment Map**

 Available from August 7<sup>th</sup> to August 25<sup>th</sup>

Available in English and

Spanish





#### **Project Schedule**

#### **Existing Conditions Review**

## Spring/Summer 2023

- Review previous planning efforts
- Document existing conditions

#### **Draft Recommendations**

#### Fall 2023

- Evaluate nationwide best practices
- Develop draft network recommendations
- Develop draft design criteria recommendations

#### Finalize Plan

#### Winter 2023

 Finalize Mobility Plan and design criteria recommendations

#### **Points of Contact**

Mai-Theresa Bernal, City of Corpus Christi

**EMAIL:** MaiB@cctexas.com

**PHONE:** (361) 826 - 3676

Roger Montelongo, City of Corpus Christi

**EMAIL:** RogerM2@cctexas.com

**PHONE:** (361) 826-3425

### Q&A

